Research Article



Early Neolithic salt production at Street House, Loftus, north-east England

Stephen J. Sherlock*

* Independent scholar (⊠ stephen.sherlock@ntlworld.com)



Evidence for prehistoric salt production in Britain has been confined to the Bronze and Iron Ages. This article presents new evidence for Early Neolithic (3800– 3700 BC) salt-working at Street House, Loftus, in north-east England. This deeply stratified coastal site has yielded the remains of a brine-storage pit and a saltern with at least three associated hearths, together with an assemblage of flint and stone tools, ceramic vessel sherds and briquetage. A process of production is suggested and parallels are drawn from contemporaneous European and later British sites. This discovery has the potential to influence future Neolithic studies considering subsistence, early technologies and exchange mechanisms.

Keywords: Britain, North Yorkshire, Neolithic, salt production, briquetage

Introduction

Evidence for Neolithic salt production in Britain is elusive. The earliest known European sites with such Neolithic evidence have been found in the Balkans, western France and Germany (Weller & Dumitroaia 2005; Ard & Weller 2012; Harding 2017: 43–52). In Britain at this time (*c.* 4000 BC) subsistence practice was characterised by a change from hunting and gathering to sedentism, and the domestication of plants and animals. Coastal dwellers became increasingly dependent upon a terrestrial diet (Cramp *et al.* 2014). This article presents evidence from northeast England of a Neolithic saltern—defined here as a designated area or installation for the production of salt—and a brine-storage tank, dating to 3800–3700 BC. A summary of the archaeological stratigraphy is supported by selected finds and a suite of radiocarbon dates, and is discussed in the context of contemporaneous European parallels. These findings from Street House begin to fill the current lacuna in evidence for the production of salt in Neolithic Britain, and are significant for our understanding of Neolithic diet, methods of food preservation and animal husbandry, as well as wider questions of distribution and value in British Neolithic society.

Received: 12 June 2020; Revised: 24 October 2020; Accepted: 13 November 2020

[©] The Author(s), 2021. Published by Cambridge University Press on behalf of Antiquity Publications Ltd.

Background

In the 1980s, two Neolithic sites were excavated at Street House: an Early Neolithic cairn and associated mortuary structure (Vyner 1984), and a Late Neolithic palisaded monument, which the excavator termed the "Wossit" (Vyner 1988) (Figure 1). Together, the sites suggested the potential for the identification of further Neolithic, as well as Mesolithic, activity in this part of North Yorkshire, somewhat geographically distant from known concentrations of Neolithic sites in the county around Rudston in East Yorkshire and Thornborough in North Yorkshire (Manby *et al.* 2003: 73; Harding 2013). Griffiths (2011: 320) reviewed the dates for the Street House Neolithic cairn as part of a programme of chronological modelling of the Mesolithic–Neolithic transition in the Midlands and the north of England, suggesting that the cairn was in use *c.* 3730–3650 cal BC (at 95.4% probability, or 3710–3660 cal BC at 68.2%).

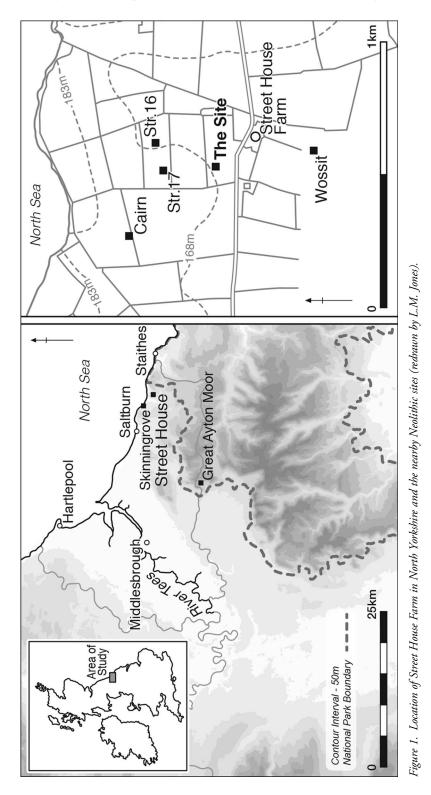
The current programme of fieldwork at Street House began in 2004, with investigations of a developed Iron Age settlement dating to c. 200–1 BC and an Anglo-Saxon cemetery dating to c. AD 630–670 (Sherlock 2012a & b), both located 200m to the east of Vyner's Early Neolithic cairn. The Iron Age settlement yielded significant evidence for salt production, continuing into the Roman period (Sherlock & Vyner 2013). The Iron Age saltern was located at 170m asl. Although only 300m from the coast, there is no direct access to the foreshore from this cliff-top site, suggesting a journey of at least 4km to the nearest beach at Skinningrove (Figure 1). While it may be possible to reduce seawater to a concentrated brine on the foreshore, the time between tides may prove problematic. Experimental reconstruction of this stage calculated a period of 4 hours to pre-boil brine and a further 2.5 hours to make salt cakes from the paste, during which time it was important to control the temperature (Tencariu et al. 2015: 130). The distance between the beach and the Street House saltern may suggest that seawater was concentrated by evaporation into a brine solution in the shelter of the valley at Skinningrove, before being transported up to the site, where heating conditions could be controlled (Sherlock & Vyner 2013: 63). Other examples of Iron Age salterns similarly situated at cliff-top sites are found at Kimmeridge in Dorset (P. Cox, pers. comm.) and 'Needle' Eye enclosure at Berwick upon Tweed, Northumberland (Proctor 2012).

The most recent investigations at Street House have revealed further evidence for Neolithic settlement (Figure 1). This includes a segmented ring-ditch (structure 16, phase I) dated to the Early Neolithic by radiocarbon assay on a hazelnut shell (*Corylus* sp.) from the lower fill of the ditch's northern segment (SUERC-70581: 4912±33 BP, 3766–3647 cal BC at 95.4%; Sherlock 2019: 17–20), and a double ring of postholes and an entrance porch marked by four further postholes (structure 17). Excavation at the current location commenced in 2016, and continued each summer to September 2019 (Figures 1–2).

The Neolithic site

The Neolithic site was located by geophysical survey in 2011 (Lawton 2019: 15). It was identified as an anomaly with a high magnetic response, which was also recognised by resistivity survey. The site is located in a pasture field, the only known disturbance of which since the Romano-British period has been the insertion of a nineteenth-century field drain.

[©] The Author(s), 2021. Published by Cambridge University Press on behalf of Antiquity Publications Ltd.



© The Author(s), 2021. Published by Cambridge University Press on behalf of Antiquity Publications Ltd.

Fig. 1 - B/W online, B/W in print 3



© The Author(s), 2021. Published by Cambridge University Press on behalf of Antiquity Publications Ltd.

4

Fig. 2 - Colour online, Colour in print

Archaeological evaluation in 2014 demonstrated that the magnetic anomaly was a very deep, cut feature (Sherlock 2019: 10, tab. 1.2).

The stratigraphic sequence

The excavation began by hand, guided by the experience of earlier work, and demonstrated that, 15m to the west, the boulder-clay horizon was covered by only 0.30m of topsoil. The geophysical survey targeted the site precisely, and the expectation was that the site would be found under this shallow topsoil, yet 0.55m of topsoil and subsoil was removed to expose a boulder-clay horizon (layer 1529). This 0.37m-thick layer of compacted clay with charcoal flecks was removed. Within layer 1529 was a 0.16m-thick charcoal deposit (layer 1532). A radiocarbon determination from a hazelnut shell (*Corylus* sp.) from within layer 1532 has yielded a date of 3977±30 BP (SUERC-68559: 2578–2455 cal BC at 95.4% probability; date modelled in OxCal v.4.2, using the IntCal13 calibration curve (Bronk Ramsey 2009; Reimer *et al.* 2013); Table 1), dating this horizon (phase 4) to the Late Neolithic.

Layers 1529 and 1532 were removed to reveal an ovoid feature measuring 8m north–south and 5m east–west (maximum dimensions). Excavation of this feature revealed three distinct phases of Early Neolithic activity. Phase 3 comprised a house (structure 18) defined by an arc of five postholes at the northern end, further postholes to the south and a suite of associated domestic artefacts. The finds assemblage includes ceramic sherds primarily from carinated bowls, lithics including leaf-shaped arrowheads, blades, cores and flakes, a saddle quern and pounder, and other stone items. These artefact typologies coupled with the radiocarbon determinations confirm an Early Neolithic date (Sherlock 2019: 16–17). Beneath phase 3, a burnt horizon (phase 2), interpreted as a saltern, has yielded six radiocarbon dates (Figure 3; Table 1). Phase-1 layers, beneath the saltern, have yet to be fully excavated.

Structural evidence for a saltern

The burnt horizon, phase 2 in the stratigraphic sequence, is interpreted here as a saltern. The principal feature is a chamber measuring 2m east-west and 2.80m north-south, with a narrow 0.60-0.90 m-wide $\times 0.90$ m-deep trench [1609] extending farther south, giving the entire complex a total length of 6.50m (Figures 3-4; numbers in square brackets indicate feature cut numbers). The chamber was defined on the west, north and east sides by burnt layers (1595 and 1598) containing oak (Quercus sp.) charcoal derived from burnt timbers (AoC Archaeology Group 2018-2019). Both of these layers yielded numerous flint tools and ceramic sherds. Within the chamber were three areas of intense burning, which I interpret to be locations of hearths [1689, 1690 & 1707]. Around the edge of each of these hearths was a concentration of fire-reddened, wedge-shaped stones and ceramic material, which I suggest to be props or supports for the oven furniture and ceramic vessels containing the brine (Figure 5), as documented at other salt-production sites (Lane & Morris 2001; Morris 2007). The stones are of substantial size, carved into an L-shape and positioned to face into the interior of the structure. The shaping and placement of these stones reinforce their interpretation as possible supports for a saltern-type structure. At the southern end of the narrow trench [1609] was a posthole [1691] and stakeholes, suggesting a possible flue or chimney. Artefacts

Sample context	Context description
(1532)	Burnt horizon sealing structure 18
(1534)	Fill of posthole [1536]
(1531)	Fill of posthole [1539]
(1522)	Burnt layer
(1552)	Fill of posthole [1556]
(1557)	Burnt surface
(1595)	Burnt surface
(THE C 11 F. C

Table 1. Radiocarbon dates from the Street House excavations (radiocarbon age calibrated in OxCal 4.2-4.3 (Bronk Ramsey 2009) using th	e
IntCal13 atmospheric curve (Reimer et al. 2013)).	

Material

Hazelnut (Corylus sp.)

Radiocarbon age

(years BP)

3977±30

2	SUERC-68560	(1534)	Fill of posthole [1536]	Hazelnut (<i>Corylus</i> sp.)	5046±27
3	SUERC-68561	(1531)	Fill of posthole [1539]	Hazelnut (<i>Corylus</i> sp.)	5022±30
4	SUERC-68562	(1522)	Burnt layer	Hazelnut (<i>Corylus</i> sp.)	5010±30
5	SUERC-68563	(1552)	Fill of posthole [1556]	Hazelnut (<i>Corylus</i> sp.)	4970±28
6	SUERC-78224	(1557)	Burnt surface	Elm (Ulmus sp.) wood	4942±26
7	SUERC-86797	(1595)	Burnt surface	Hazelnut (<i>Corylus</i> sp.)	4898±32
8	SUERC-86798	(1594)	Fill of gully [1609]	Hazelnut (<i>Corylus</i> sp.)	4880±32

* Laboratory: SUERC, Scottish Universities Environmental Research Centre. ** Calibrated date range at 95.4% probability.

Laboratory

no.*

SUERC-68559

9

Sample no.

(Figure 3)

1

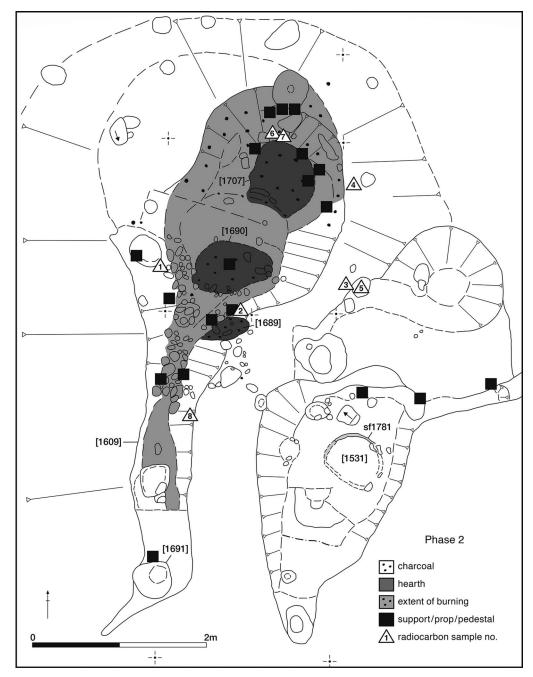
Calibrated date range**

(cal BC)

2578-2455

3949-3777

3943-3711 3942-3706 3892-3662 3774-3656 3715-3638 3711-3634



in print

B/W online, B/W

3 -

Fig.

Figure 3. Plan of the site (phase 2), showing the main features and the location of supports/props/pedestals and selected radiocarbon samples (redrawn by L.M. Jones).

found *in situ* included stone prop sf1956 near posthole [1691], ceramic vessel sf3549 in the centre of trench [1609] and ceramic prop sf3285 in the northern arm or spur of the 'flue' opposite hearth [1690] (Figure 3).



Figure 4. Saltern viewed from the north, showing intense burnt horizon within the feature (photograph by S.J. Sherlock).

To the south-east of the saltern was a pit [1531] with a clay lining (sf1781), which may have been a tank for storing the concentrated brine solution before it was heated over the hearth (Figure 6). The fragmentary lining (sf1781), 0.55m in diameter, was distinguished by its distinctive colour and compacted surface. Wedge-shaped stones were recorded along the north-east edge of a channel to the east of the pit, interpreted as a wooden chute along which the brine debouched (Figure 3).

The Street House saltern has survived undisturbed by agricultural or other activities because it lay nearly 3m below the present ground surface. I suggest that there was a deliberate

[©] The Author(s), 2021. Published by Cambridge University Press on behalf of Antiquity Publications Ltd.



Figure 5. Detail of northern hearth [1707] showing fire-reddened stones, including one with circular marking (top, centre), looking north (photograph by S.J. Sherlock).

Late Neolithic (phase 4, 3977±30 years BP; SUERC-68559; Table 1) closure event at the site, which sealed the saltern and subsequent Neolithic house beneath a clay cap, thus protecting the site from later disturbance.

Dating evidence

Table 1 lists the suite of radiocarbon dates from the Street House Neolithic site. Bayesian modelling of the six samples from phase-2 features indicates a date of 3800–3700 BC (Figure 7). Phases 2 and 2a (Figure 7) comprise the dark, burnt layers around the saltern and hearths, with phase-2a material representing periodic cleaning and reuse of the three hearths. These dates form a tight group and are in accordance with the stratigraphic sequence of sampling and excavation. The most recent date from the chamber returned by the radiocarbon sampling is 4898±32 years BP (SUERC 86797; Figure 3: sample 7) from a hazelnut shell (*Corylus* sp.) from layer (1595) on the north-west side of the chamber.

The finds

The excavation of the site has yielded over 3100 finds, including over 1861 flints, and 468 chips and flakes surviving as debitage from manufacturing tools using local stone; none postdate the Neolithic. Some of the flints have forms that resemble Mesolithic tools, and may either be earlier, reflecting a Late Mesolithic phase, or indicate the longevity of some types.



Figure 6. Clay lining sf1781 within the brine-storage tank [1531], looking north-west (photograph by S.J. Sherlock).

A total of 18 wedge-shaped worked stones are associated with the saltern. These stones, along with 27 ceramic items, are categorised here into three groups: wedge-shaped supports, props or pedestals and a possible clip, and ceramic material (Figures 8–10 & Table 2). The wedge-shaped stones are considered to have supported a structure upon which clay vessels were placed. Typologically, many of these shaped stones resemble others found in Middle to Late Bronze Age and Iron Age salt-working assemblages, but are previously unknown or unrecognised in Neolithic contexts in Britain.

Over 750 sherds of Neolithic pottery and more than 40 fragments of baked ceramic material, weighing approximately 4kg in total, were recovered from phase-2 and -3 deposits. While the assemblage has yet to be fully analysed, initial cataloguing indicates that the majority of the vessels are of the type of carinated bowl known from the Early Neolithic period

[©] The Author(s), 2021. Published by Cambridge University Press on behalf of Antiquity Publications Ltd.

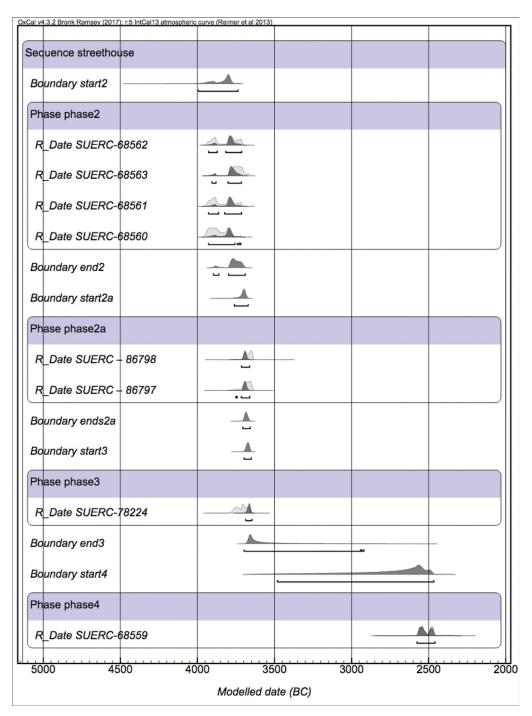


Figure 7. Modelled probability distributions for the radiocarbon dates from Street House: phase 2 represents activity associated with the saltern and hearths; phase 2a represents periodic cleaning and reuse of the three hearths; phase 3 relates to the dwelling (structure 18) over the saltern; and phase 4 is dated by burnt material sealing structure 18 in the Late Neolithic period (modelling was undertaken by A. Hoaen using Oxcal v4.3.2 and the IntCal13 atmospheric curve (Reimer et al. 2013; Bronk Ramsey 2017)).

7 - Colour online, Colour in print

Е.

[©] The Author(s), 2021. Published by Cambridge University Press on behalf of Antiquity Publications Ltd.

Stephen J. Sherlock




Figure 8. Selected saltern furniture (drawn by L. Hutchinson).

(Figure 9: sf1843). No complete pots were found within the chamber, although base fragment sf2238 was found at the north-east edge of hearth [1707], and near-complete vessel sf3549 was found on the south side of hearth [1689] (Figures 3 & 9). A number of sherds

© The Author(s), 2021. Published by Cambridge University Press on behalf of Antiquity Publications Ltd.

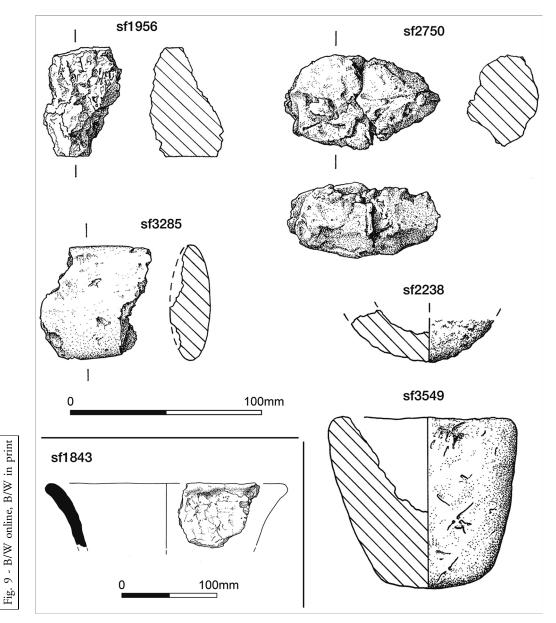


Figure 9. Saltern props and ceramic vessels (drawn by L. Hutchinson).

found around the hearths have a milky white surface patina (Figure 10: sf2985i). This appears to resemble salt-scale (Sherlock 1921: 13) and is described on vessels of later date from Cowbit in Lincolnshire (Morris 2001a: 41). To confirm this interpretation, X-ray fluor-escence (XRF) analysis has focused on the identification of chlorine (Cl). The results suggest significant variation in the amounts of chlorine measured in sherds of Neolithic pottery from 1m above the saltern in phase-3 deposits, unwashed sherds from soil samples from phase 2,

Stephen J. Sherlock




Figure 10. Examples of sherds from the saltern (photographs by S.J. Sherlock).

Fig. 10 - Colour online, Colour in print

sherds directly associated with the phase-2 saltern, and a control group of Romano-British sherds from features excavated in the same field in 2013 (Marks 2021).

The vessel assemblage comprises predominantly broken body sherds—some conjoining and some found in stacked heaps—and rim sherds from carinated bowls. The vessel walls

[©] The Author(s), 2021. Published by Cambridge University Press on behalf of Antiquity Publications Ltd.

Small find	Context	Dimensions: H × W × Th; Diam (mm)	Weight (g)	Description
Wedge-sha	ped supp	orts		
sf2600i	1595	51 × 26 × 27	45	Fire-reddened stone with notch and flat base
sf2600ii	1595	47 × 37 × 42	96	Fire-reddened stone with mica inclusions
sf2614	1611	130 × 151 × 50	2059	Notched sandstone block with angled face
sf2630	1626	$31 \times 74 \times 32$	69	Fire-reddened stone with groove and lip
sf2870	1522	155 × 85 × 111	2605	Fire-reddened squared stone block
sf3417	1687	$77 \times 70 \times 50$	287	Fire-reddened stone with notch and flat base
sf3433	1693	111 × 95 × 60	866	Notched sandstone block
sf3486	1693	47 × 35 × 35	49	Angled notched stone with burning on base
Saltern pro	ps, pedes	tals		
sf1956	1569	55 × 35 × 20	85	Pink 'erratic' stone with flattened base and charcoal marks
sf2750	1522	$37 \times 80 \times 45$	102	Ceramic, irregularly shaped with burnt encrustations on top surface
sf3285	1687	15 × 55 × 45	32	Ceramic lentoid-shaped prop, pink-grey (heavily fired) fabric
Ceramic m	aterial			
sf1843	1522	Th 10	75	Rim sherd from a carinated bowl
sf2238	1598	Th 10; base Diam 70	69	Rounded base, pink-buff clay, found in north-east corner of chambe
sf2985i	1665	Th 13	33	Body sherd, white staining and surface residue
sf2985ii	1665	_	144	Three sherds, adhering together, top view
sf2985iii	1665	Th 7–8	59	Three body sherds
sf3091	1668	Th 10	47	Rim sherd from a carinated bowl
sf3223	1598	_	132	Three sherds, adhering together, side view
sf3245	1598	Th 7	81	Rim sherd from a carinated bowl
sf3263	1597	Th 7	286	Ten body sherds, some joining
sf3549	1693	H 60; Diam 88	456	Near-complete vessel, found within [1609]

Early Neolithic salt production at Street House, Loftus, north-east England

15

vary between 6 and 12mm in thickness and are coarsely tempered with medium to large white quartz and quartzitic grits, and organic matter. The interior surfaces of the vessel sherds are consistently heavily abraded, and, where surviving, exterior surfaces exhibit fingertip and fingernail impressions, and are occasionally burnished.

Discussion

Excavations at Street House have revealed an Early Neolithic feature with no known direct parallels in Neolithic Britain. Three possible interpretations for the burnt phase-2 feature are considered here. First, could the feature be a "crematorium", similar to sites excavated and described by Mortimer (1905: 247) on the Yorkshire Wolds in the nineteenth century? This interpretation can be dismissed because no human bone has been identified in any of the samples of burnt material collected. If bone had been present in the phase-2 feature, it should have survived, given that human bone was found at the cairn and mortuary structure just 250m to the north-west of the site (Vyner 1984).

A second possible interpretation is a pottery kiln, based upon the shape of the feature, evidence for intense burning and the hundreds of ceramic sherds found within the feature. Wasters, in the form of distorted, shattered or spalled pots, however, are often associated with pottery kilns, and no such vessels or damaged sherds are associated with the Street House feature. Moreover, pottery kilns similar to the Street House structure are currently unknown from the Neolithic period in Britain. It is a presumption that, at this time, pots were fired in features more akin to a bonfire, perhaps through to the Late Bronze Age (Brown 2016: 5).

The third possibility is that the feature is a saltern. This interpretation rests on the distinctive characteristics of the artefact assemblage for which there are parallels from a number of salt-working sites in Britain of Bronze Age and Iron Age date. A recent study of salt production presents evidence for 31 Bronze Age sites in Britain, the earliest evidence coming from Brean Down in Somerset, dating to *c*. 1400 BC (Bell 1990: 165; Kinory 2012: 12 & 14). At the Late Bronze Age site at Billingborough in Lincolnshire, briquetage and ceramic pedestals with broad bases were found in pit 78256, with an associated radiocarbon date of 2500 ±100 BP (HAR-3101: 840–390 cal BC; Chowne *et al.* 2001: 92). Late Bronze Age saltworking equipment, including cupped pedestals and props, was recovered from both the North and South Rings at Mucking in Essex, and "flues" were noted (Barford 2016: 197). Examples of supports and structural material similar to that found at Street House —albeit ceramic rather than stone—have been found at Iron Age sites in Lincolnshire, where angled pieces and pedestals were used to raise vessels above the direct heat of the fire (Lane & Morris 2001: 50; Morris 2007: 437).

Beyond Britain, in Central Europe, Harding (2017: 44) has published evidence for Neolithic salt production in both Poland and the Balkans. The site at Kraków-Rżąka 27 in Poland yielded briquetage vessels from the pre-Cucuteni and Cucuteni Cultures (Harding 2017: 55), which are visually similar to the Street House ceramic vessels. The site of Poiana Slatinei in Romania, with its associated Criş pottery and a nearby salt well, has yielded a broad range of Neolithic dates, and is arguably the earliest salt-production site in the world, dating to 6050–5500 BC (Weller & Dumitroaia 2005).

[©] The Author(s), 2021. Published by Cambridge University Press on behalf of Antiquity Publications Ltd.

A few other European examples provide useful, although later, parallels for the Street House material. There is Late Neolithic evidence for brine evaporation at coastal sites in Spain, and at the third-millennium BC Molino Sanchón II, Zamora, Spain, brine was extracted from a lake (Guerra Doce et al. 2015: fig. 15.3.3; Weller 2015: 194 & fig. 8). At Molino Sanchón II the brine was evaporated within coarse ceramic pots with rounded bases, which were placed on clay pedestals (Guerra Doce et al. 2015: 172, fig. 15.3.3). These pots resemble Street House vessel sf2238 (Figure 9). The salt cakes formed following evaporation were then extracted by breaking the vessels (Guerra Doce et al. 2015: fig. 15.3.6). While the number of sherds at Molino Sanchón II was considered to be substantial (approximately 30 000 sherds)—partly as the result of breaking the vessels to retrieve the salt cakes there were many Beaker sherds placed around the drying area as deliberate ritual deposition, described by the excavator as "votive offerings" (Guerra Doce et al. 2015: 172). At Street House, clusters of pottery sherds-broken and stacked-were recorded around the edge of the hearths (Figure 10: sf2985ii & sf3223). While it is unknown whether these also represent ritual deposits, I suggest that the position of these sherds probably reflects a functional task of the salt-working process, rather than ritual deposition.

A review of ceramic evidence from coastal sites in western France has also identified potential salterns at Champ-Durand (Vendée), Couture (Charente-Maritime) and La Sauzaie (Charente-Maritime) dating to 3400–2900 BC (Ard & Weller 2012: fig. 281). At Champ-Durand, the pottery from an internal ditch has also been examined by XRF, and high levels of chlorine detected (Ard & Weller 2012: figs 266 & 277). The pottery from Street House is visually similar to the ceramic vessels from Champ-Durand and Couture (Ard & Weller 2012: fig. 274; see Figure 10). At La Sauzaie a feature initially interpreted as a potter's kiln could be a saltern (Pautreau 1974; Ard & Weller 2012: 328–29).

Compared to these European sites, the dates for salt-working at Street House are earlier than those for the sites in western France and Spain, but post-date those in Poland and the Balkans. It is now apparent that the saltern feature at Street House dates to the "Carinated Bowl Neolithic" strand of Neolithisation, considered to be a migration from the Nord-Pas de Calais of north-western Europe to the British Isles between 4000 and 3800 BC (Sheridan 2007, 2021: 180–81). While the saltern feature dates to 3800–3700 BC, the salt-working technology probably arrived with these migrating people. Cultural material from the Street House site includes Carinated Bowl ceramics and lithics, including leaf-shaped arrowheads, as well as archaeobotanical evidence for cereal cultivation. Analysis of lipid deposits from some of the Street House Carinated Bowls indicates an element of dairy processing (I. Wiltshire, *pers. comm.*), possibly for consumption—a practice recognised elsewhere in the Early Neolithic (Cramp *et al.* 2014).

Based upon the artefacts and excavated evidence from Street House, I can suggest the following stages for salt production, further developing the *châine opératoire* described for the Zamora site (Guerra Doce *et al.* 2015: 170):

- 1. Collection of seawater, which is evaporated into a more concentrated brine solution and transported to the site. This process may have taken place at Skinningrove, the nearest point with suitable beach access.
- 2. Transfer of brine into storage tank [1531] via the wooden chute.

[©] The Author(s), 2021. Published by Cambridge University Press on behalf of Antiquity Publications Ltd.

Stephen J. Sherlock

- 3. Decanting the brine from tank [1531] into vessels over the three hearths [1689, 1690, 1707]. The vessels could have been placed on a timber frame supported by the stone and ceramic props. The timbers may have been pre-soaked and positioned so as to withstand indirect heat from the hearths.
- 4. Evaporation of brine leading to crystallisation into salt cakes within the vessels.
- Breaking the ceramic vessels to obtain the salt cakes. The abraded internal surfaces of sherds from Street House and from sites in western France (Ard & Weller 2012) may have occurred during the extraction of the salt cakes from the vessels.
- 6. A final stage is proposed in which the salt cakes are reshaped into a standard size for transport and exchange.

The production of salt by evaporation was only possible at certain times of the year (Morris 2001b: 404). In the Early Neolithic, salt was a rare commodity, probably reserved for special occasions or for selected individuals, but the waste product formed by the debris from this process could have been given to animals as salt licks (Kinory 2012: 105).

The question emerges as to why no other Neolithic salt-works have been found in Britain. There are known Iron Age sites in the so-called "Briquetage Zone" above high water level on the coasts of eastern and southern England, between Lincolnshire and Poole Harbour in Dorset (Harding 2017: fig. 7.1). As sea level along the Yorkshire coast was approximately 2.50–3m lower in the Neolithic than today, coastal locations where salt could have been produced are now possibly >200m offshore, based on the evidence from around the Tees estuary and the coast-line between Teesmouth and Saltburn (British Geological Survey 2016: P916107.jpg, Teesside). A study of the cliff between Huntcliff Station and Robin Hood's Bay found evidence for erosion at the rate of 0.075m per annum (Lim *et al.* 2005), which, if extrapolated back 6000 years to the Early Neolithic, means that Street House would be 450m farther from the sea than it is today. I suggest that Neolithic salt-working sites along the east coast of England have been lost due to rising sea levels and coastal erosion, but where they do exist they are likely to be found where the geology favours survival, such as on the Northumberland coast, and they will be associated with other evidence for Neolithic activity.

Neolithic activity at Street House appears to have exploited Mesolithic clearings. Daily tasks, such as foraging and grazing, may have taken place within an area of at least a 4–5km radius to incorporate access to the foreshore at Skinningrove (accounting for lower sea levels in the Neolithic and coastal erosion). In addition to establishing a new settlement, salt production was pioneered here, and we can envisage local exchange, with the nearest known site 7km to the south, at Newton Mulgrave cairn (Spratt 1993: 77). A wider exchange network should also be considered—one which may have included objects in addition to stone tools and salt—that could be associated with status, such as stone axes from outside the area (e.g. the polished axe from Borrowdale, Cumbria, excavated from the façade trench of the Early Neolithic cairn; Vyner 1984: 175).

Clearly, the range of Neolithic evidence at Street House indicates a significant concentration of activity, with the Early Neolithic cairn and mortuary structure to the north-west and

[©] The Author(s), 2021. Published by Cambridge University Press on behalf of Antiquity Publications Ltd.

house (structure 16) to the north-east. The setting is important as all sites are intervisible. The saltern is on a ridge and can be seen from the valley to the east. This site is protected from winds from the north and west, and thus sheltered to enable the control of the pyrotechnology needed to transform a liquid into a solid. The use of fire will have been a special and memorable event, perhaps only to be eclipsed by the ceremonial burning of the mortuary structure (Griffiths 2011: 320; Table 1).

As salt is an essential staple, the control of quantity and supply is crucial within societies, but status is also reflected through ownership as a symbol of wealth (Weller 2015: 194). At other Neolithic salt-working centres in Europe, the communities regulating the production and distribution of salt benefited from great wealth. The site of Provadia-Solnitsata in Bulgaria, for example, flourished between 5500 BC and 4900 BC as a vast urban centre with a salt-production area extending over 0.50ha, and a large number of Linearbandkeramik settlements in the Schwäbisch Hall area in Germany developed around sources of salt (Harding 2017: 44 & 47). Although Street House is not comparable to these European examples in terms of scale, the concentration of monuments at this location may be a reflection of significant investment in a nascent, thirty-eighth-century BC salt 'industry'.

Conclusions

The results of recent archaeological investigations at Street House in north-east England have recovered evidence for the first known example of specialised salt production in Neolithic Britain. A saltern with hearths for the heating of brine in ceramic vessels has parallels in later periods of British prehistory and from Neolithic sites in Eastern, Central and Western Europe. Salt production was associated with a nearby Early Neolithic house and funerary cairn, and human activity at Street House extends back to the Late Mesolithic. It is notable that salt-working occurred at Street House at a time of dietary change from marine to dairy products, and that this is associated with the Carinated Bowl Neolithic migration from the Nord-Pas de Calais.

The full extent of salt production at the site is still to be determined. The geophysical survey that prompted the sub-surface investigations reported here identified a second, similar anomaly 10m to the north, suggesting the possibility of another saltern or associated feature, and therefore a much larger scale of operation. The implications of salt-working in Neolithic Britain are wide ranging, and the evidence from Street House will initiate debate over the mechanisms of the production, distribution and consumption of salt, its potential utilisation in craft-working, as well as its importance in ritual and status.

Acknowledgements

I am grateful to the landowner, Tony Garbutt, for permitting access to the site, and to my small team of willing excavators who come each year. Particular thanks to Phil Abramson, Mel Dalton, Linda Davies, Andy Hoaen (University of Worcester), Sue Jackson, Pete Johnson, James Lawton (geophysics), Rob Nichols, Jenny Parker, Bruce Webb-Ireland and Isabel Wiltshire (University of Bristol). Blaise Vyner kindly commented on the pottery found in 2016, and Spencer Carter and Rob Young commented upon flint from the excavations. Malin Holst examined potential bone samples. Yvette Marks (Department of Archaeology,

Sheffield University) examined pottery samples by XRF. Lester Jones provided technical graphics support. I would like to thank Janice Kinory for discussions on salt in the spring of 2020. Andrew Fielding kindly commented on an earlier draft of the text, and Anthony Harding, Tom Lane, Elaine Morris and Steven Willis encouraged my ideas for the function of the feature. All errors, however, remain with the author.

Funding statement

This research received no specific grant from any funding agency or from commercial and not-for-profit sectors.

References

- AoC Archaeology Group. 2018–2019. Report on environmental samples from Street House, structure 18. Report prepared for Stephen Sherlock Services, Edinburgh.
- ARD, V. & O. WELLER. 2012. Les vases de 'type Champ-Durand': témoins d'une exploitation du sel au néolithique récent dans le Marais poitevin, in R. Joussaume (ed.) L'enceinte néolithique de Champ-Durand à Nieul-sur-l'Autise (Vendée): 309–33. Chauvigny: Association des publications Chauvinoises.
- BARFORD, P. 2016. Fired clay, in C. Evans,
 G. Appleby & S. Lucy (ed.) *Lives in land: Mucking excavations by Margaret and Tom Jones,* 1965–78: 196–203. Oxford: Oxbow.
- BELL, M. 1990. Brean Down excavations 1983–1987 (English Heritage Archaeological Report 15). London: English Heritage.
- British Geological Survey. 2016. P916107.jpg. Available at: http://earthwise.bgs.ac.uk/index.php?title=File: P916107.jpg&filetimestamp=20160412172237
- & (accessed 18 February 2021). BRONK RAMSEY, C. 2009. Bayesian analysis of radiocarbon dates. *Radiocarbon* 51: 337–60. https://doi.org/10.1017/S0033822200033865
- 2017. Methods for summarising radiocarbon datasets. *Radiocarbon* 59: 1809–33. https://doi.org/10.1017/RDC.2017.108
- BROWN, N. 2016. Prehistoric Ceramics Research Group research framework: agenda and strategy (Prehistoric Ceramics Research Group Occasional Publication 7). Salisbury: Wessex Archaeology.
- CHOWNE, P., R.M.J. CLEAL & A.P. FITZPATRICK. 2001. Excavations at Billingborough, Lincolnshire, 1975–78, a Bronze Age–Iron Age settlement and salt-working site (East Anglian Archaeology

Report 94). Salisbury: Trust for Wessex Archaeology.

- CRAMP, L.J.E., J. JONES, A. SHERIDAN, J. SMYTH, H. WHELTON, J. MULVILLE, N. SHARPLES & R.P. EVERSHED. 2014. Immediate replacement of fishing with dairying by the earliest farmers of the North-east Atlantic archipelagos. *Proceedings of the Royal Society B: Biological Sciences* 281. https://doi.org/10.1098/rspb.2013.2372
- GRIFFITHS, S. 2011. Chronological modelling of the Mesolithic–Neolithic transition in the Midlands and north of England. Unpublished PhD dissertation, Cardiff University.
- GUERRA DOCE, E., F.J.A. MORAS, G.D. CASTRO,
 A.L.P. LAZARO & J.V. RECIO. 2015. Bell
 Beaker pottery as a symbolic marker of property rights: the case of the salt production centre in Molino Sanchón II, Zamora, Spain, in
 M.P.P. Martínez & L. Salanova (ed.) *The Bell Beaker transition in Europe: mobility and local evolution during the third millennium BC*:
 169–81. Oxford: Oxbow.
- HARDING, A. 2017. *Salt in prehistoric Europe*. Leiden: Sidestone.
- HARDING, J. 2013. Cult, religion and pilgrimage: archaeological investigations at the Neolithic and Bronze Age monument complex of Thornborough, North Yorkshire (Council for British Archaeology Research Report 174). York: Council for British Archaeology.
- KINORY, J. 2012. Salt production, distribution and use in the British Iron Age (British Archaeological Report British Series 559). Oxford: Archaeopress. https://doi.org/10.30861/9781407309729
- LANE, T. & E.L. MORRIS (ed.). 2001. A millennium of salt making: prehistoric and Romano-British salt production in the Fenland (Lincolnshire

[©] The Author(s), 2021. Published by Cambridge University Press on behalf of Antiquity Publications Ltd.

Archaeology and Heritage Report Series 4). Sleaford: Heritage Trust of Lincolnshire.

- LAWTON, J. 2019. Geophysical surveys at Street House 2005–14, in S.J. Sherlock (ed.) A Neolithic to late Roman landscape on the north-east Yorkshire coast: excavations at Street House, Loftus, 2004–17 (Tees Archaeology Monograph Series 7): 11–15. Hartlepool: Tees Archaeology.
- LIM, M., D.N. PETLEY, N.J. ROSSER, R.J. ALLISON, A.J. LONG & D. PYBUS. 2005. Combined digital photogrammetry and time-of-flight laser scanning for monitoring cliff evolution. *Photogrammetric Record* 20(110). http://dx.doi.org/10.1111/j.1477-9730.2005. 00315.x
- MANBY, T.G., A. KING & B.E. VYNER. 2003. The Neolithic and Bronze Ages: a time of early agriculture, in T.G. Manby, S. Moorhouse & P. Ottaway (ed.) *The archaeology of Yorkshire: an* assessment at the beginning of the 21st century (Yorkshire Archaeological Society Occasional Paper 3): 35–116. Leeds: Yorkshire Archaeological Society.
- MARKS, Y. 2021. Looking for the evidence of salt at Street House using XRF technology (Teesside Archaeology Society Bulletin 25).

Stockton-on-Tees: Teesside Archaeology Society. MORRIS, E.L. 2001a. Briquetage, in T. Lane &

- E.L. Morris (ed.) A millennium of salt making: prehistoric and Romano-British salt production in the Fenland (Lincolnshire Archaeology and Heritage Report Series 4): 33–62. Sleaford: Heritage Trust of Lincolnshire.
- 2001b. Salt production and distribution, in
 T. Lane & E.L. Morris (ed.) A millennium of salt making: prehistoric and Romano-British salt production in the Fenland (Lincolnshire Archaeology and Heritage Report Series 4): 389–404. Sleaford: Heritage Trust of Lincolnshire.
- 2007. Making magic: later prehistoric and early Roman salt production in the Lincolnshire Fenland, in C. Haselgrove & T. Moore (ed.) *The later Iron Age in Britain and beyond*: 430–43. Oxford: Oxbow.
- MORTIMER, J.R. 1905. Forty years' researches in British and Saxon burial mounds of Yorkshire, including Romano-British discoveries. London: A. Brown.
- PAUTREAU, J.-P. 1974. L'Habitat peu-richardien de La Sauzaie commune de Soubise (Charente-Maritime) (Circonscription des Antiquités Préhistoriques de

Poitou-Charentes 185). Poitiers: Imprimerie du C.E.A.N.

- PROCTOR, J. 2012. The Needles Eye enclosure, Berwick on Tweed. Archaeologia Aeliana, 5th Series, 41: 19–122.
- REIMER, P.J. *et al.* 2013. IntCal13 and Marine13 radiocarbon age calibration curves 1–50 000 years cal BP. *Radiocarbon* 55: 1869–87. https://doi.org/10.2458/azu_js_rc.55.16947
- SHERIDAN, J.A. 2007. From Picardie to Pickering and Pencraig Hill? New information on the 'Carinated Bowl Neolithic' in northern Britain, in A. Whittle & V. Cummings (ed.) Going over: the Mesolithic–Neolithic transition in North-west Europe (Proceedings of the British Academy 144): 441–92. Oxford: Oxford University Press. https://doi.org/10.5871/bacad/9780197264140. 003.0023
- 2021. A view from north of the border, in G. Hey & P. Frodsham (ed.) New light on the Neolithic of northern England: 177–88. Oxford: Oxbow.
- SHERLOCK, R.L. 1921. *Rock salt and brine*. London: HMSO.
- SHERLOCK, S.J. 2012a. *Late prehistoric settlement in the Tees Valley and north-east England* (Tees Archaeology Monograph Series 5). Hartlepool: Tees Archaeology.
- 2012b. A royal Anglo-Saxon cemetery at Street House, Loftus, north-east Yorkshire (Tees Archaeology Monograph Series 6). Hartlepool: Tees Archaeology.
- 2019. A Neolithic to late Roman landscape on the north-east Yorkshire coast: excavations at Street House, Loftus, 2004–17 (Tees Archaeology Monograph Series 7). Hartlepool: Tees Archaeology.
- SHERLOCK, S.J. & B.E. VYNER. 2013. Iron Age salt working on the Yorkshire coast at Street House, Loftus, Cleveland. *Yorkshire Archaeological Journal* 85: 46–67. https://doi.org/10.1179/0084427613Z.

0000000024 SPRATT, D.A. (ed.). 1993. *Prehistoric and Roman archaeology of north-east Yorkshire* (British Archaeological Report British Series 104). London: Council for British Archaeology.

TENCARIU, F.-A., M. ALEXIANU, V. COTIUGĂ, V. VASILACHE & I. SANDU. 2015. Briquetage and salt cakes: an experimental approach of a prehistoric technique. *Journal of Archaeological Science* 59: 118–31. https://doi.org/10.1016/j.jas.2015.04.016

[©] The Author(s), 2021. Published by Cambridge University Press on behalf of Antiquity Publications Ltd.

- VYNER, B.E. 1984. The excavation of a Neolithic cairn at Street House, Loftus, Cleveland. *Proceedings of the Prehistoric Society* 50: 151–95. https://doi.org/10.1017/S0079497X00007519
- 1988. The Street House Wossit: the excavation of a later Neolithic and Early Bronze Age palisaded ritual monument at Street House, Loftus, Cleveland. *Proceedings of the Prehistoric Society* 54: 173–202.

https://doi.org/10.1017/S0079497X00005818

- WELLER, O. 2015. First salt making in Europe: an overview from Neolithic times. *Documenta Praehistorica* 42: 185–96. https://doi.org/10.4312/dp.42.12
- WELLER, O. & G. DUMITROAIA. 2005. The earliest salt production in the world: an early Neolithic exploitation in *Poiana Slatinei*-Lunca, Romania. *Antiquity* Project Gallery 79: 1–4. Available at: http://www.antiquity.ac.uk/projgall/weller306/ (accessed 18 February 2021).

© The Author(s), 2021. Published by Cambridge University Press on behalf of Antiquity Publications Ltd.